
City of Salem Archaeological CLEARANCE Form Worksheet

This FORM is for City of Salem HPO Review of projects involving ground disturbing activity within the CRPZ per APP# 3.20					
SECTION 1: PROPERTY INFO	HCR Case Num	HCR Case Number:			
Project Name:					
Street Address:					
City: County:					
Dept/Division Project #					
If there is not a street address, inc	lude the Township, Range,	and Section, cross streets,	or other address descrip	tion	
Owner: Private	Local Gov	State Gov	Federal Gov	Other:	
Project Manager Name:	Er	nail:	Phone:		
Project Archaeologist: E		ail: Phone:			
Type of Project? New Construction Infrastructure/Utility Alteration/Addition				Alteration/Addition	
Estimated Project Timeline/Construction date(s): <u>TBD</u>					
Depth of Ground Disturbance?		Stratigraphy known?			
Inadvertent Discovery Plan?	Citywide IDP Drojec	ide IDP 🔲 Project Specific			
SECTION 2: Project Class - Check the appropriate box					
There are three classes of projects					
Class 1 Minor Historic Clearance Authorization (for ground disturbing activity within CRPZ not impacting undisturbed soils, and no known archaeological sites)					
Class 2 Minor Historic Clear	rance Authorization (for g				
where archaeological testing is required to demonstrate no archaeological resources are present within the project area).					
Class 3 Major Historic Clearance Authorization (for ground disturbing activity within CRPZ impacting a known archaeological site.					
SECTION 3: PROJECT DESCRIPTION					
Describe what work is proposed, including the depth of disturbance and what will be installed or constructed. Include drawings, photos, cut sheets (product descriptions), additional sheets, and other materials as necessary. For vacant lots, please describe the intended use.					


City of Salem Archaeological CLEARANCE Form Worksheet

SECTION 4: A	NTICIPATED PROJE	CT IMPACT ARCHAEOLOGICAL RESOURCES		
Describe the expected impact on archaeological resources as a result of the project. Please refer to APP #3.20 for evaluation of effect. If unknown at the time of submittal please note below, and either state the intent for an archaeological testing plan to be prepared & the timeline for submittal or attach.				
The project has NO ADVERSE EFFECT on archaeological resources as a result of ground disturbing activity				
The project will have a minor impact on an archaeological resource that is eligible or already listed in the National Register, and therefore there is a LEVEL ONE ADVERSE EFFECT .				
The project will have a moderate impact on archaeological resources that are eligible or already listed in the National Register, therefore there is a LEVEL TWO ADVERSE EFFECT.				
		ct on an archaeological resource that is eligible or already listed in the National		
Register, and therefore there is a LEVEL THREE ADVERSE EFFECT.				
Date of Submission:				
SECTION 8: ATTACHMENTS				
REQUIRED		One photo is sufficient for vacant property		
		Project area Site Plan		
		Grading plans, Geotech reports, or other relevant materials Historic Compliance Coordination Form		
	ESERVATION OFFICE	ER Criteria – <i>Official use only</i>		
Criteria:		activity will not impact native, undisturbed soil.		
	No known significant archaeological site, feature or object exists within the proposed ground disturbance			
	area.	ss 2)		
	 Treatment Plan (Class 3) Mitigation Plan (Class 3) 			
	Inadvertent Disco			
Review Process:				
1100633.	Notification: SHPO/Tribes Internal Depts: Roundtable.			
Finding of	of □ Concur with the effect determination above RECEIVED STAMP □ Do not concur with the effect determination above.			
Effect:				
Documents meeting all aspects of the digital submission policy may be submitted by email to				
kfitzgerald@cityofsalem.net				

SW CORNER OF MARION AND LIBERTY




SE CORNER OF MARION AND HIGH



NE CORNER OF UNION AND HIGH



NW CORNER UNION AND LIBERTY





HIGH STREET FAÇADE (Taken from the corner of High and Marion)